

Date: October 12, 2023

- To: Newmarket Conservation Commission Bart McDonough, Director of Planning and Community Development
- From: Autumn Scott, Regional Planner Jackson Rand, GIS Planner Jennifer Czysz, Executive Director

RE: Newmarket Open Space Plan Kickoff

Due to unforeseen circumstances, we are not able to join the Conservation Commission as planned this evening. However, to not lose time and progress, we wanted to send along the materials we planned to share and discuss with you. The following outlines the enclosed materials and related next steps for each.

Project Scope and Timeline

The overall project will update the Town's Open Space Conservation Plan Chapter: <u>https://www.newmarketnh.gov/planning-board/pages/newmarket-master-plan</u> Staff will attend an upcoming meeting to review the project scope and timeline in more detail.

Updated Maps

A first step in the project is to update the existing maps found throughout the chapter. Following please find seven draft updated maps.

The Ask:

This evening or before the next meeting, review the maps for accuracy and general comments. Send comments to <u>ascott@strafford.org</u> and <u>jrand@strafford.org</u>.

Implementation of the 2007 Chapter

Also included in this packet please find Chapter 8 Recommendations of the Plan. To help outline direction for the updated chapter, we need to assess where we are today.

<u>The Ask:</u>

Compile notes on progress toward implementing each of the recommendations. For those that are complete or in progress, note as such. For those that are not complete, note whether they are still relevant and should be retained.

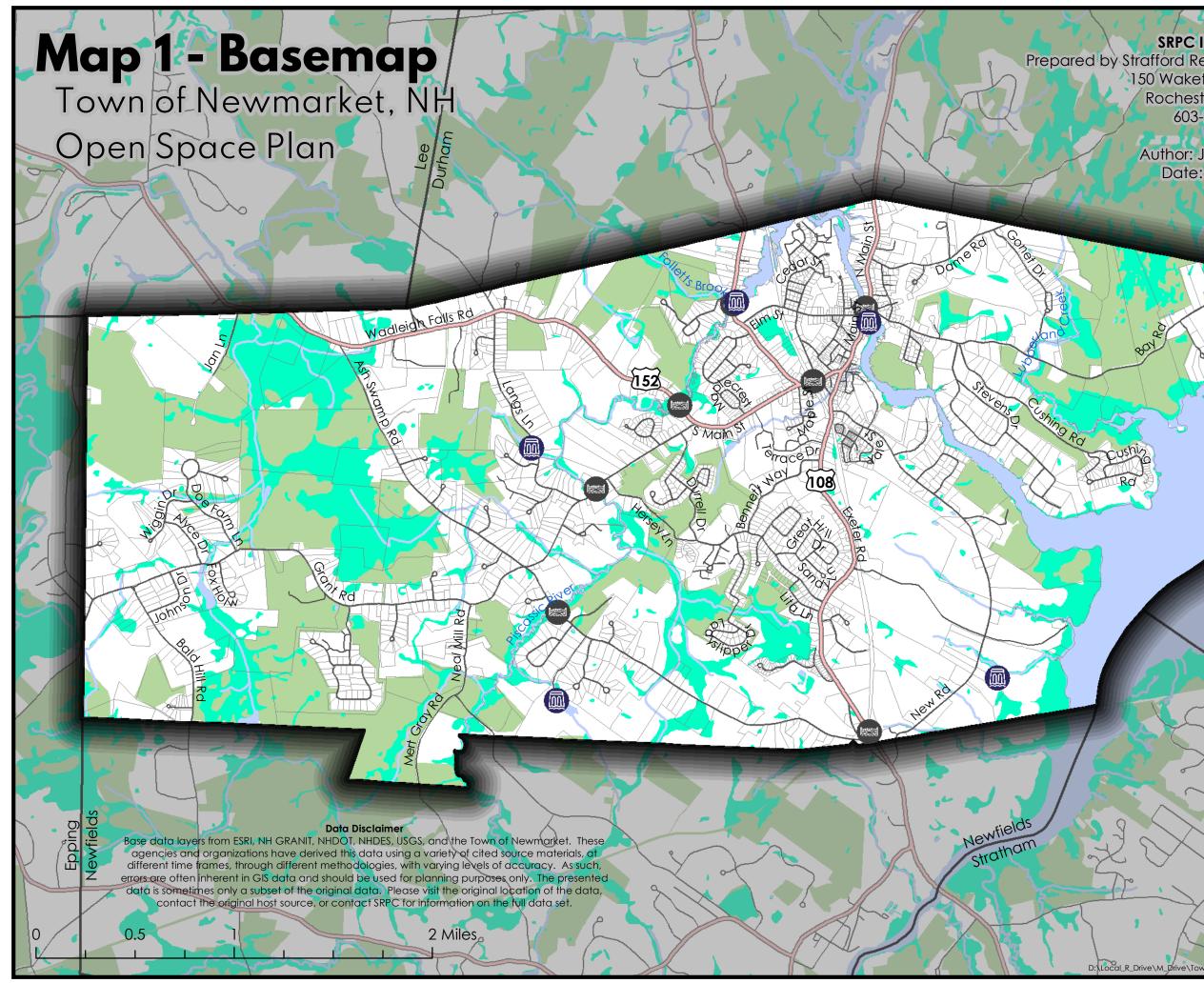
Send comments to <u>ascott@strafford.org</u>

STRAFFORD REGIONAL PLANNING COMMISSION

150 Wakefield Street, Suite 12, Rochester, NH 03867

Barrington | Brookfield | Dover | Durham | Farmington | Lee | Madbury | Middleton | Milton | New Durham Newmarket | Northwood | Nottingham | Rochester | Rollinsford | Somersworth | Strafford | Wakefield





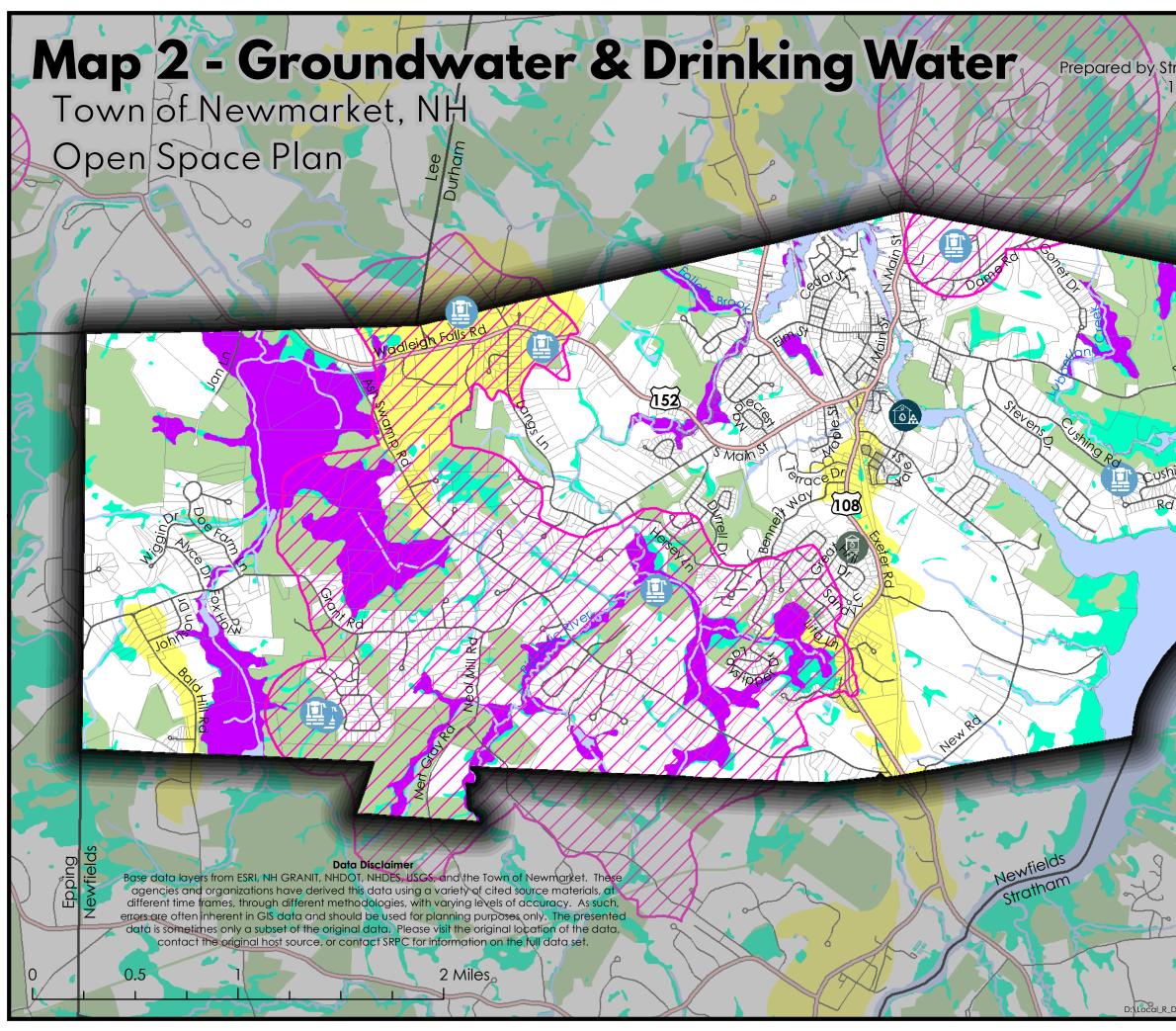
Prepared by Strafford Regional Planning Commission 150 Wakefield Street #12 Rochester, NH 03867 603-994-3500

> Author: Jackson Rand Date: 8/18/2023





rive\M_Drive\Towns\Newmarket\OpenSpacePlan\2023\MXD\OpenSpacePlan_Newmarket_2023.mxc



Prepared by Strafford Regional Planning Commission 150 Wakefield Street #12 Rochester, NH 03867 603-994-3500

> Author: Jackson Rand Date: 8/18/2023

Legend

- Major Roads
- Local Roads
- Parcels
- **Rivers and Streams**
- Lakes and Ponds
- Wetlands
- **Conservation Lands**

Public Water Supply Wells

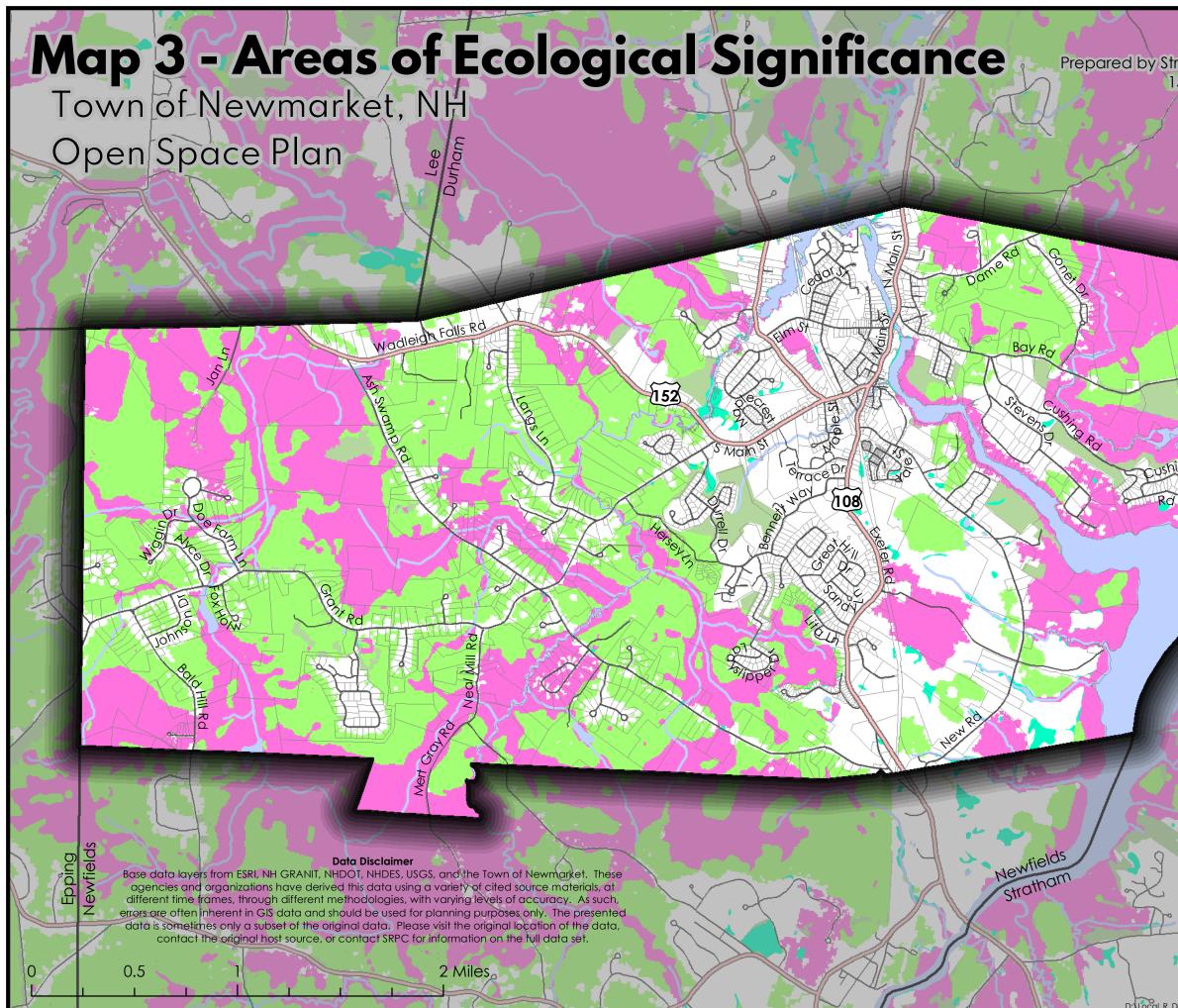


Wastewater Treatment Plant



Water Towers

Stratified Drift Aquifers Prime Wetlands Wellhead Protection Areas



Prepared by Strafford Regional Planning Commission 150 Wakefield Street #12 Rochester, NH 03867 603-994-3500

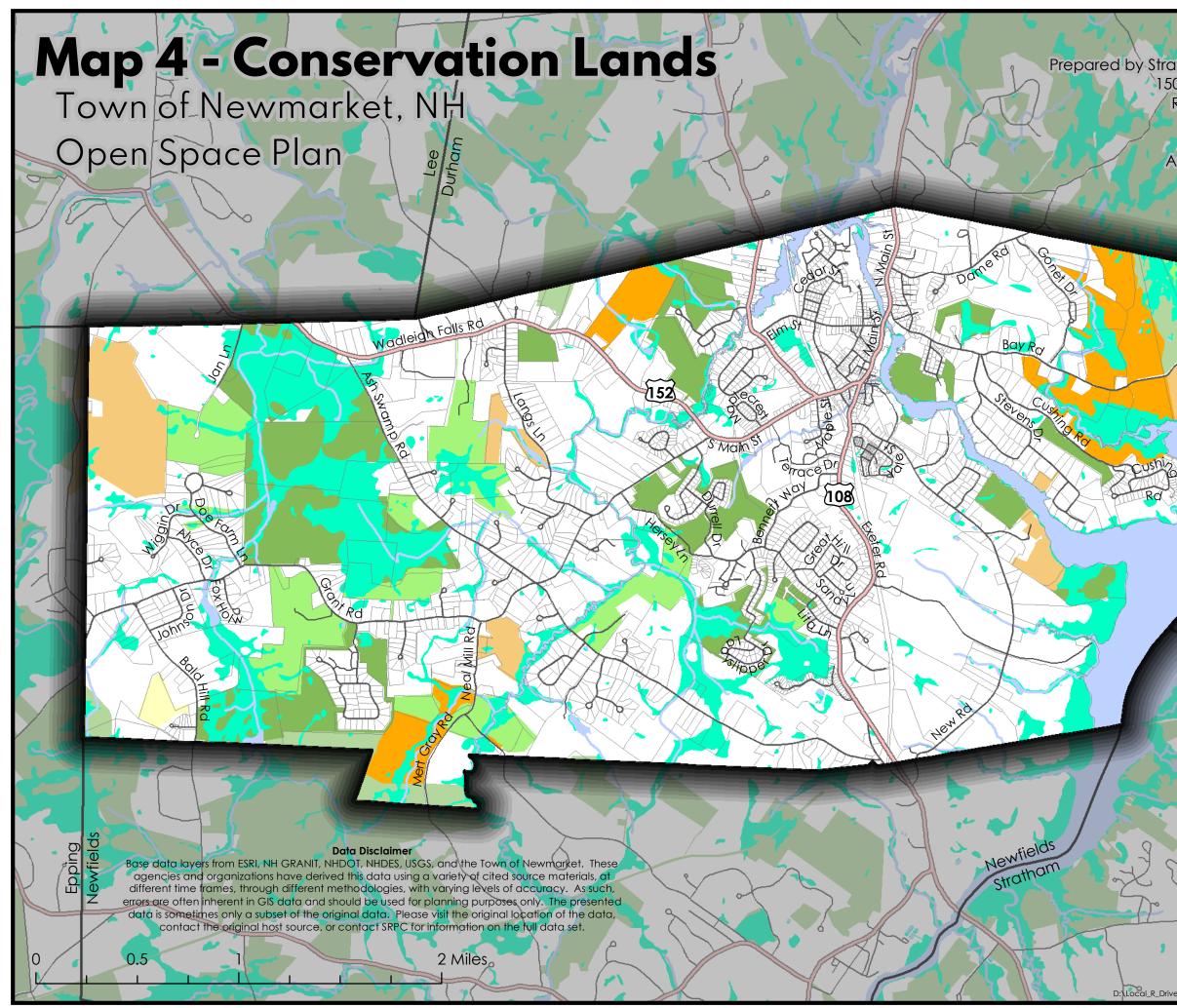
> Author: Jackson Rand Date: 8/18/2023



- Major Roads
- Local Roads
- Parcels
- Rivers and Streams
- Lakes and Ponds
- Wetlands
- Conservation Lands

Wildlife Action Plan (NH Fish & Game)

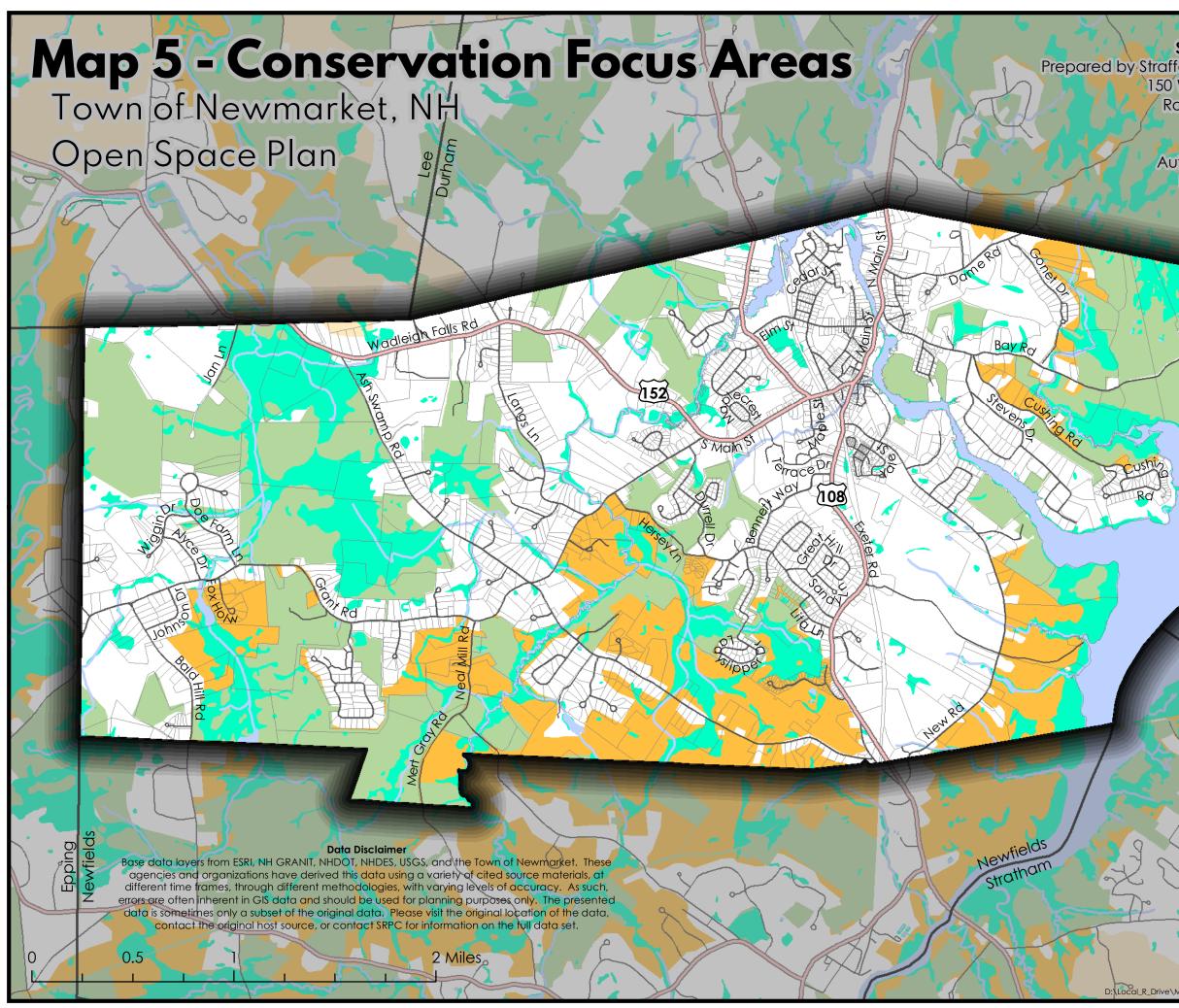
- Highest Ranked Habitat in NH
- Highest Ranked Habitat in the Biological Region



Prepared by Strafford Regional Planning Commission 150 Wakefield Street #12 Rochester, NH 03867 603-994-3500

> Author: Jackson Rand Date: 8/18/2023





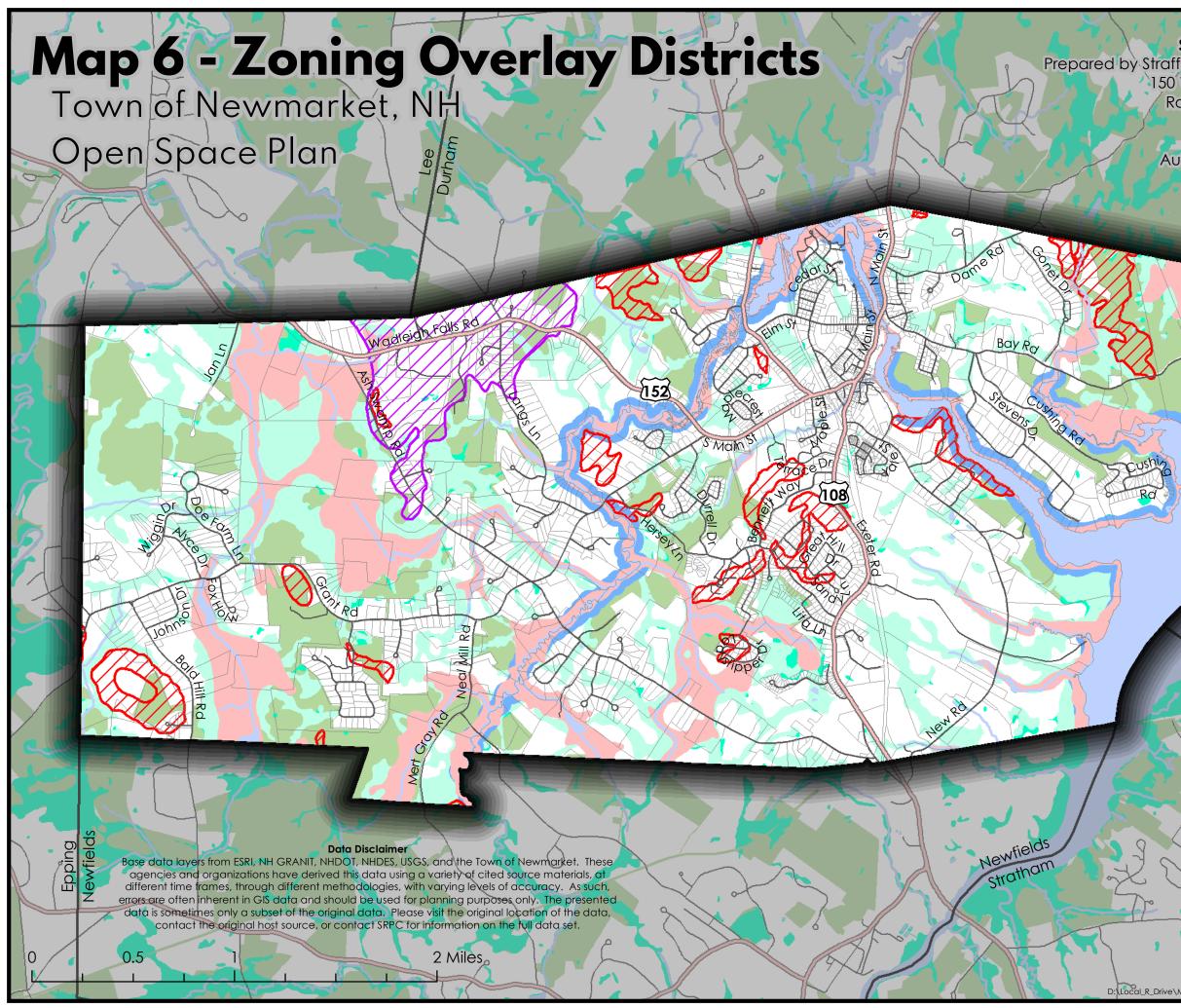
Prepared by Strafford Regional Planning Commission 150 Wakefield Street #12 Rochester, NH 03867 603-994-3500

> Author: Jackson Rand Date: 8/18/2023

Legend

- Major Roads Local Roads Parcels Rivers and Streams Lakes and Ponds Wetlands Conservation Lands Coastal Conservation Plan Core Area
 - Supporting Natural Landscapes

rive\M_Drive\Towns\Newmarket\OpenSpacePlan\2023\MXD\OpenSpacePlan_Newmarket_2023.mxc



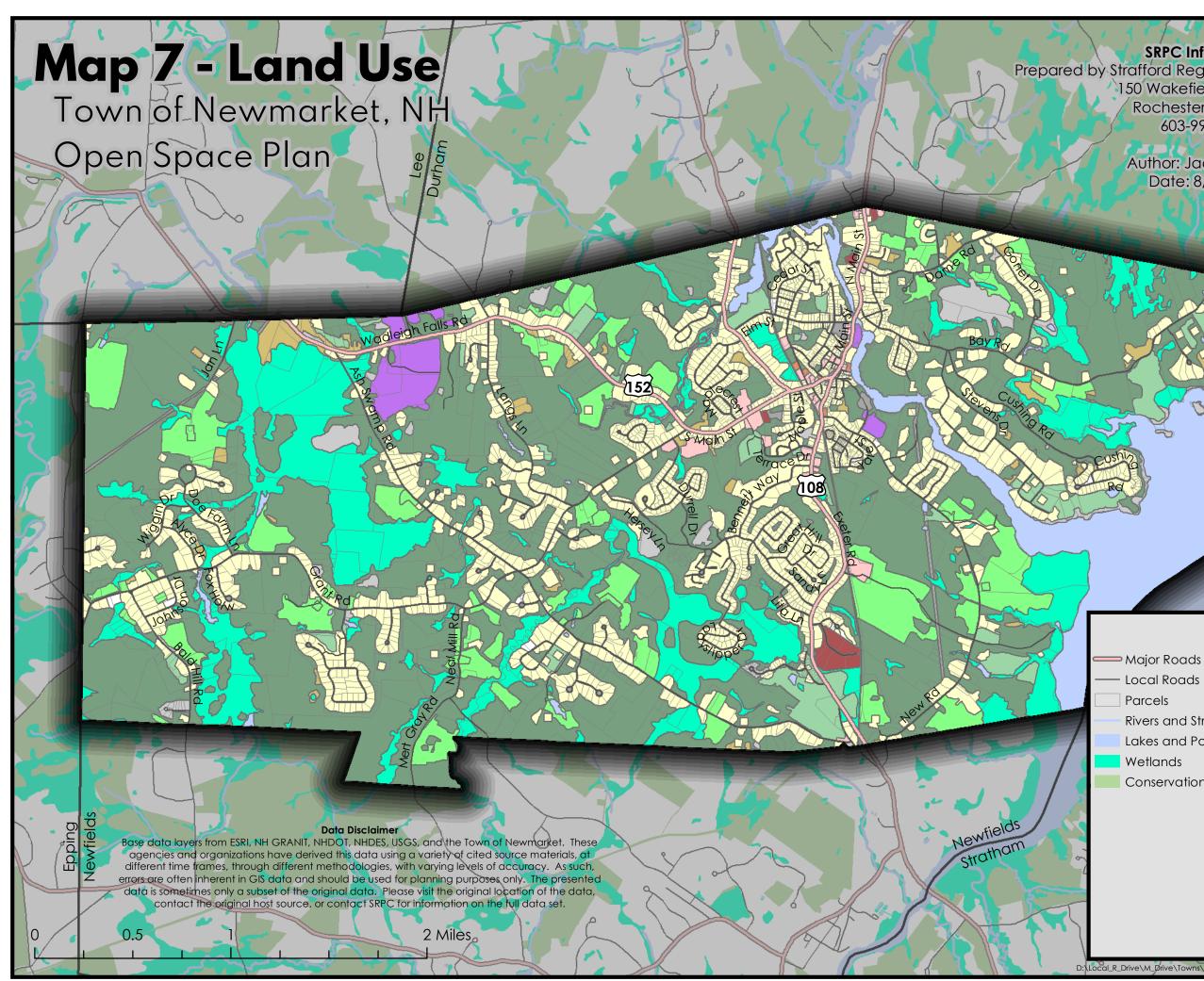
Prepared by Strafford Regional Planning Commission 150 Wakefield Street #12 Rochester, NH 03867 603-994-3500

> Author: Jackson Rand Date: 8/18/2023

Legend

- Major Roads
- Local Roads
- Parcels
- **Rivers and Streams**
- Lakes and Ponds
- Wetlands
- Conservation Lands Aquifer Protection Overlay District Steep Slope Protection Overlay District Floodplain Protection Overlay District
 - Shoreland Protection Overlay District Wetland Protection Overlay District

ve\M_Drive\Towns\Newmarket\OpenSpacePlan\2023\MXD\OpenSpacePlan_Newmarket_2023.mxd



Prepared by Strafford Regional Planning Commission-150 Wakefield Street #12 Rochester, NH 03867 603-994-3500

> Author: Jackson Rand Date: 8/18/2023

Legenc	
--------	--

Land Use

- Local Roads
- Parcels
- Rivers and Streams
- Lakes and Ponds
- Wetlands
- Conservation Lands

Agriculture
Commercial, Services, Institutional
Forest Land
Industrial
Industrial/Commercial Complexes
Mixed Developed Uses
Other Natural or Barren Land
Outdoor and Urban Built-Up Land
Residential
Transitional Natural Lands
Transpo, Utilities
Vacant Land
Water
Wetlands

See Chapter 8 for more details on recommendat	tions.						
RECOMMENDATIONS	Conservation Commission	Open Space Commission	Planning Board & Dept	Town Council	Public Works Dept	Recreation Dept	Town Webmaster
EDUCATION AND STEWARDSHIP							
Erect and/or maintain information kiosks at the following conservation areas: Wiggin Farm-Tuttle Swamp, Piscassic River-Loiselle, Heron Point Sanctuary, Sliding Rock, and Schanda Park	X						
Provide information on town conservation lands and conservation issues to the public through the Town of Newmarket website and the public access Channel 13	Х						X
Conduct annual monitoring visits to Town-owned conservation lands and Town-held conservation easements	Х						
Review the Town Ordinances that pertain to use of conservation lands to ensure that the ordinances are consistent with the purposes for which the land was conserved	Х						
Develop a walking trail on the Piscassic River- Loiselle Conservation Area that connects to Follet's Brook conservation lands	Х					X	
Continue to evaluate and implement opportunities to develop a walking trail network throughout Town and connecting to open spaces in neighboring towns	X					Х	
Maintain the open fields and implement other management activities at the Wiggin Farm-Tuttle Swamp and Piscassic River-Loiselle Conservation Areas; follow management plan	X				X		
Re-Affirm Commitment to the Land Trust Alliances (LTA) Standards and Practices				X			
Host educational workshops on conservation topics and lead field trips to conservation areas to promote public awareness and involvement	X						

SPREADSHEET OF SUMMARY OF RECOMMENDATIONS

RECOMMENDATIONS	Conservation Commission	Open Space Commission	Planning Board & Dept	Town Council	Public Works Dept	Recreation Dept	Town Webmaster
EDUCATION AND STEWARDSHIP, CONT							
Collaborate with the Great Bay Resource Protection Partnership on implementing the Natural Resource Management Plan for the Tuttle Swamp Watershed	X				X		
LAND CONSERVATION							
Dedicate 100% of the Land Use Change Tax to the Town Conservation Fund	X	X					
Use tax lien properties to enhance existing network of conservation lands		X		X			
Designate the Town-owned properties on Lita Lane as a conservation area		X		X			
Maintain a list of priority conservation areas identified in this Plan and work with interested landowners and conservation partners to protect specific parcels in these areas	X	X					
Work with a conservation partner to place conservation easements on existingTown-owned land that is owned and managed as conservation purposes but not currently protected		Х		X			
Continue to collaborate with other conservation organizations including the Great Bay Resource Protection Partnership and the Southeast Land Trust of New Hampshire to conserve priority areas within Newmarket	X	X			1		
Continue to leverage Town conservations funds for land protection projects by regularly applying for funds from State and Federal grant programs	x	X					
Continue to reserve \$500,000 of the \$2 million land acquisition bond for the acquisition of athletic fields for public and school use					T	x	
LAND USE PLANNING					2		
Adopt this Open Space Plan as part of the Newmarket Master Plan			X	X	1		

RECOMMENDATIONS	Conservation Commission	Open Space Commission	Planning Board & Dept	Town Council	Public Works Dept	Recreation Dept	Town Webmaster
LAND USE PLANNING, CONT							
Develop a Town record-keeping system to accurately and efficiently track existing lands in and additions to the network of conservation lands and subdivision open spaces in Newmarket			X				
Update existing and implement new land use planning tools to provide additional protection to the Aquifer Overlay District and Wellhead Protection Area			X	X			
Require open space design development for residential subdivisions			X				
Implement all feasible Stormwater Management practices to prevent and minimize runoff that contains contaminants and causes erosion			X		X		
Implement the wetland mitigation projects in Newmarket as identified in a 2003 Report to the NH Estuaries Project, as opportunities and funding allow	Х		x				
Evaluate the tidal wetlands (saltmarsh) to assess for potential designation as prime wetlands, similar to the freshwater prime wetlands designation	X						
Maintain involvement in committees related to the Lamprey River including the Lamprey River Advisory Committee and the Lamprey River In- Stream Flow Study Committee				X			